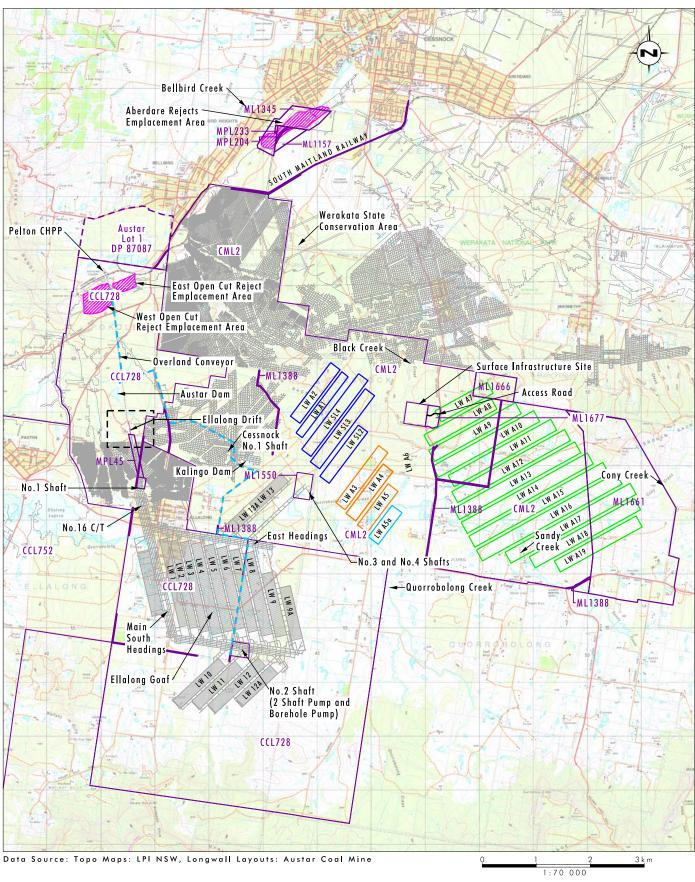


Plans







Layout for Stage 1 Longwall Panels (complete)
Layout for Stage 2 Longwall Panels (complete)

□ Layout for Stage 2 Longwall Panels (complete)
□ Layout for Stage 2 Extension Longwall Panel (complete)
□ Layout for Proposed Stage 3 Longwall Panels (MOD 3)

Reject Emplacement Areas

Old Workings

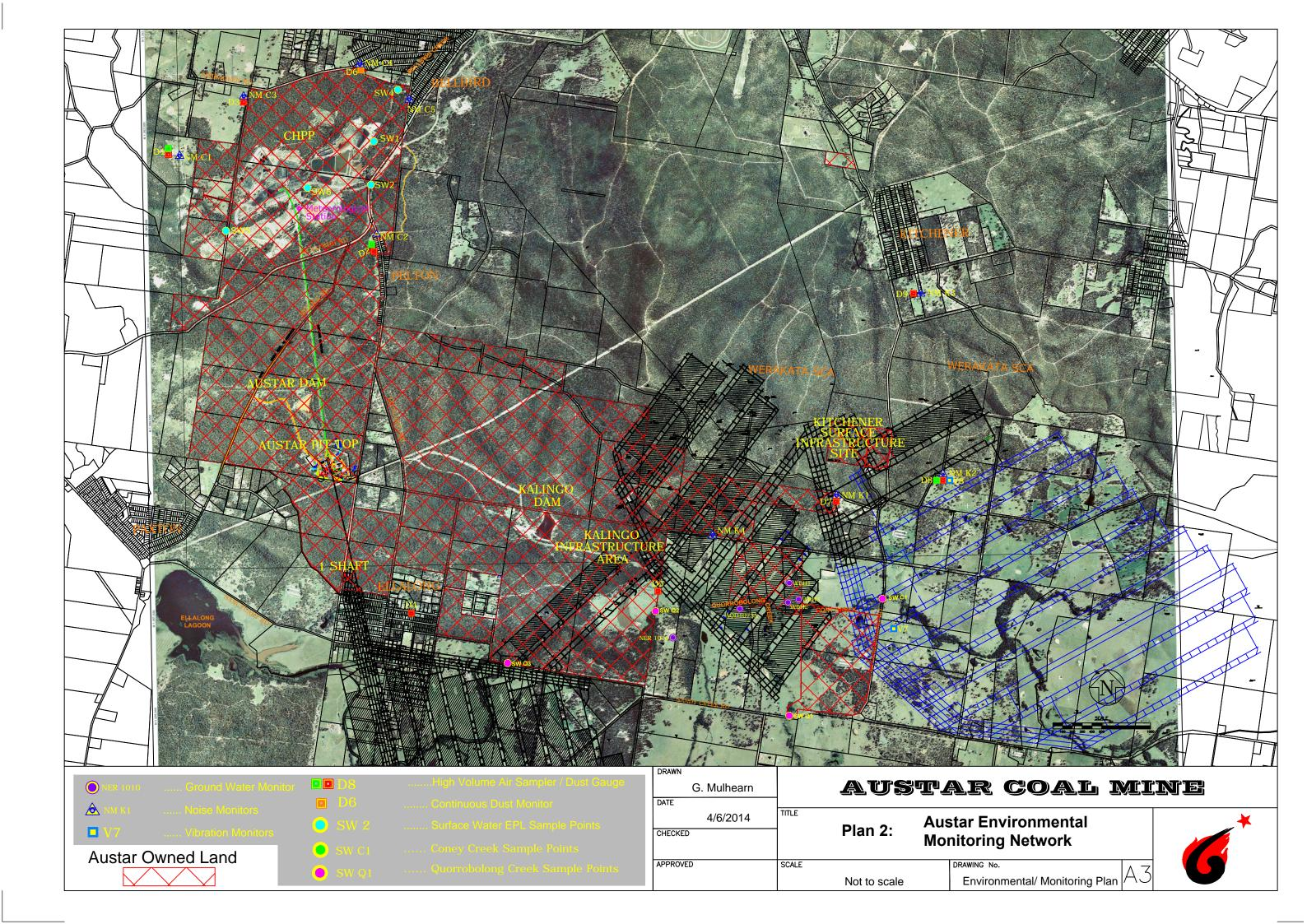
Mining Lease Boundary

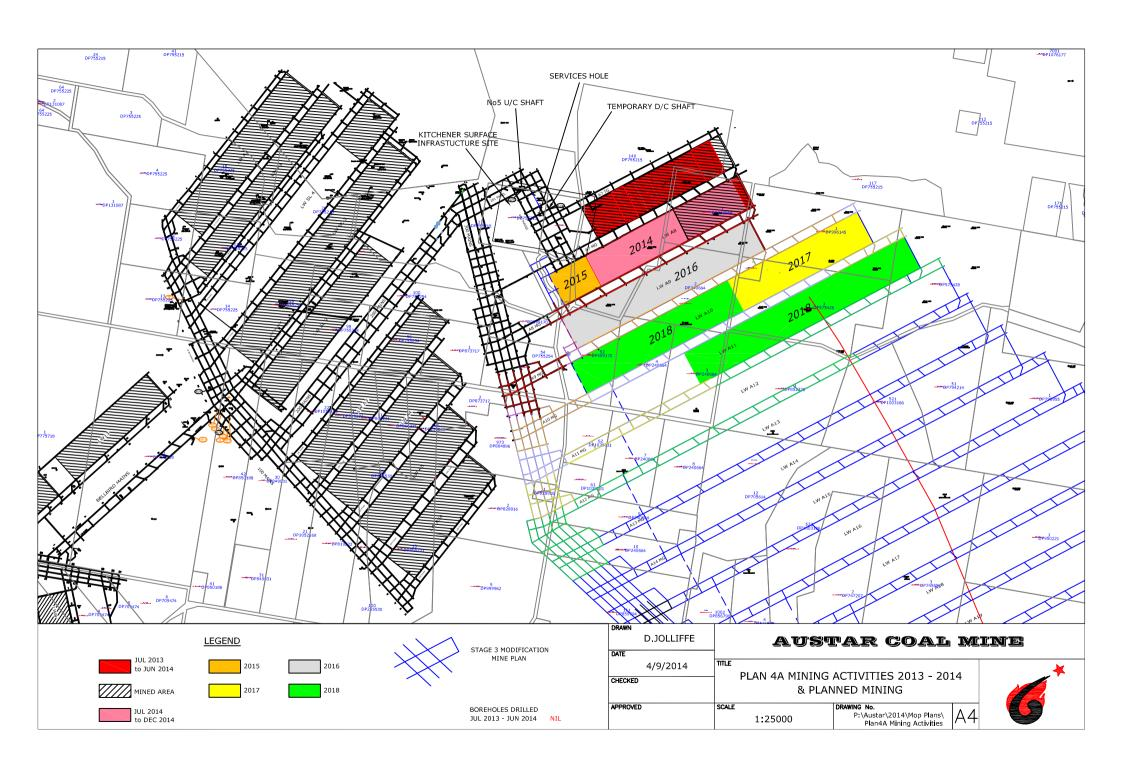
Austar owned CHPP Land

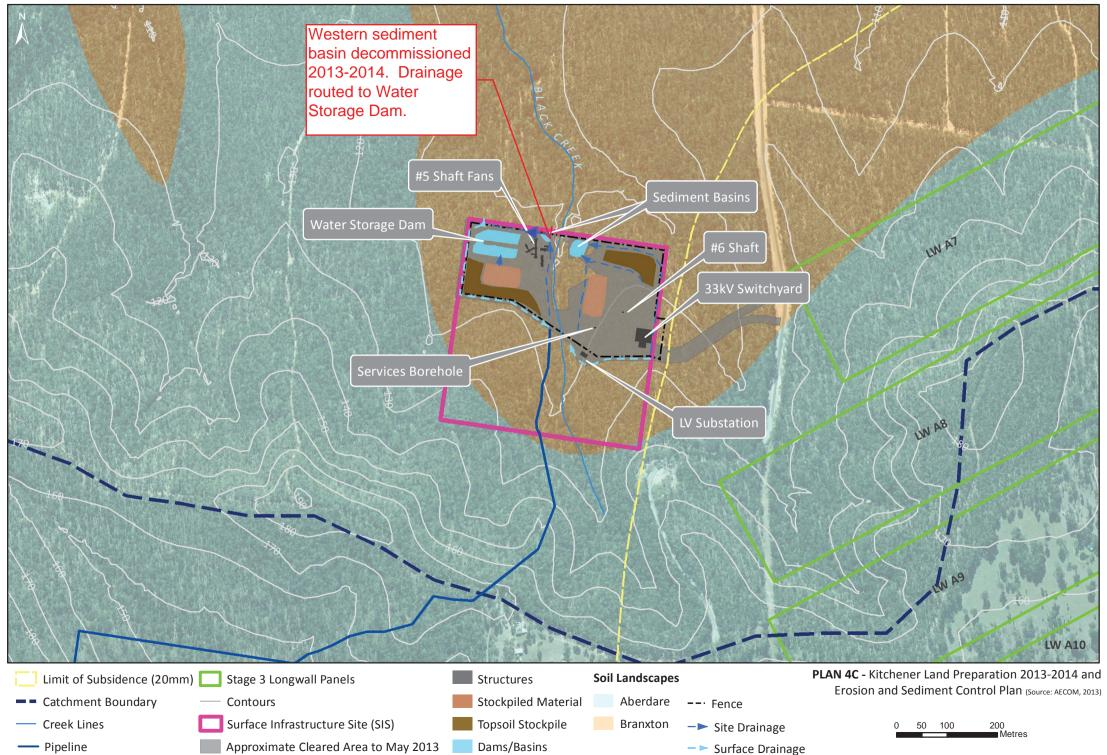
--- Water Pipeline

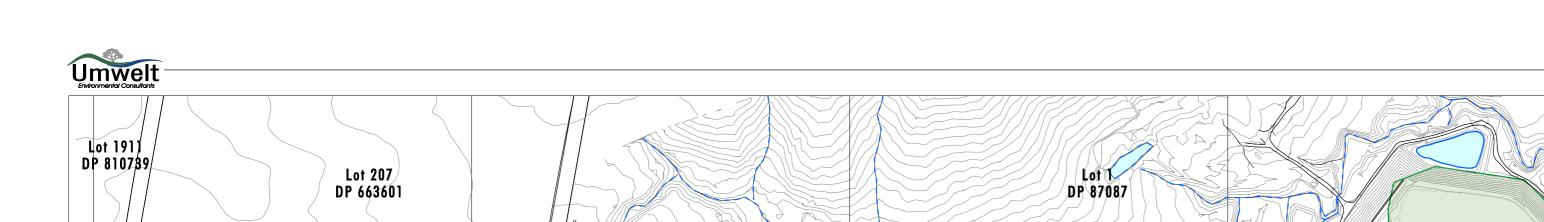
Plan 1

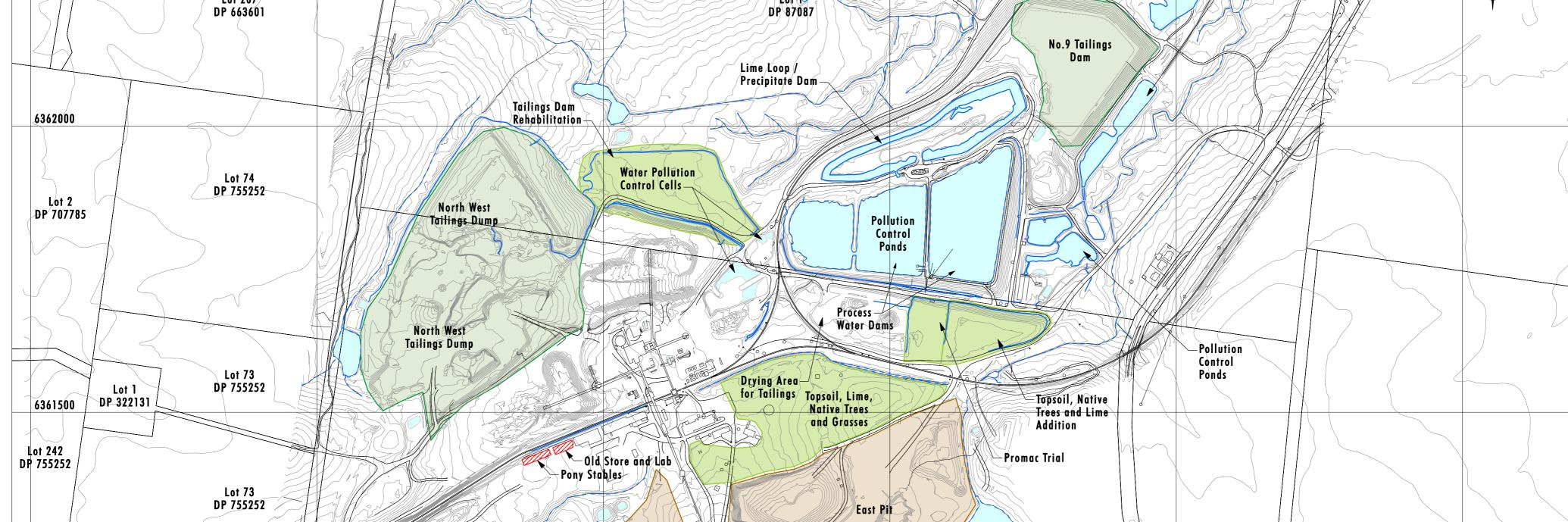
Austar Mine Complex











Lot 1 DP 69968

Limed, Trees, Grass & Topsoil

Lot 68
DP 755252

340500

West Pit B
West Pit Overburden
Stockpile

Lot 2 DP 69968 DP 124547

342500

Lot 145 DP 755215

1:5000

- Emergency Overflow

Dam

Legend

63/61/000

Signature:

Source: Austrar Coal Mine

Rehabilitation Domains
--- Clean Water
Reject Emplacement Area
Area Revegetated to Native Bushland
Previously Rehabilitated Areas
Buildings Proposed to Demolished

PLAN 5B

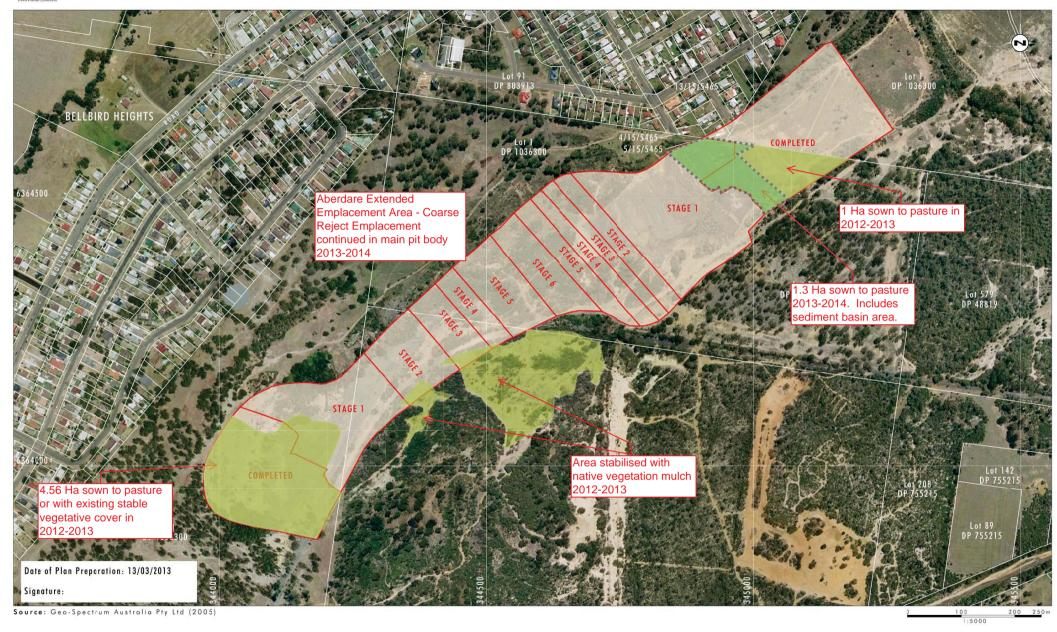
<u>30</u>0 m

Pelton CHPP -Rehabilitation Schedule

Note: 1m and 10m Contour Interval, Projection MGA Zone 56

Date of Plan Prepartaion: 09/05/2008



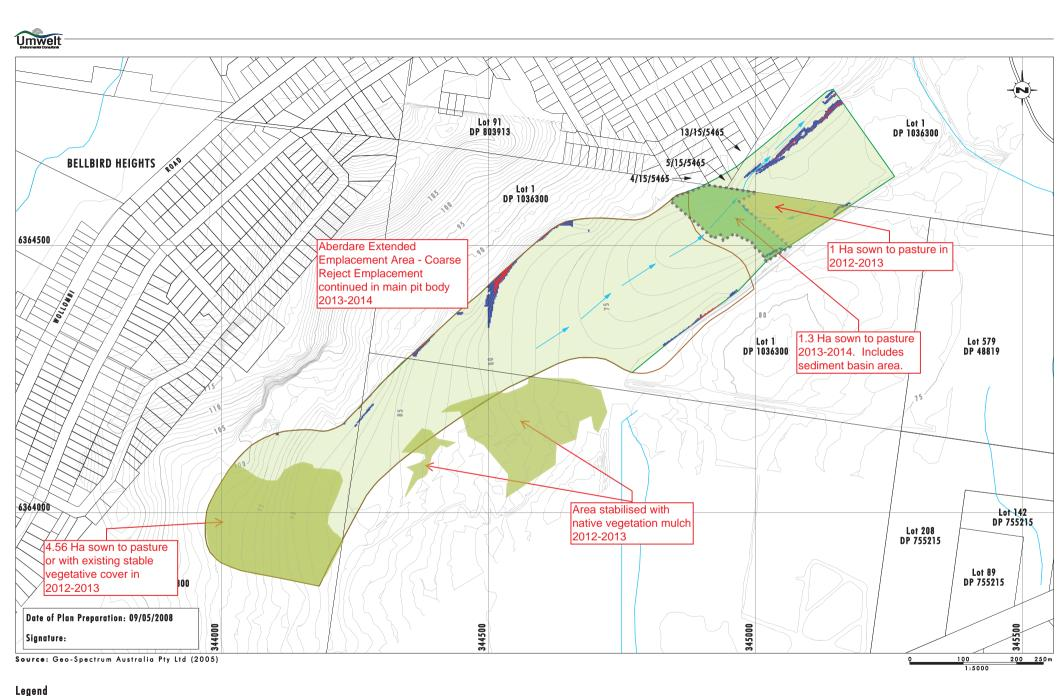


Legend

Staged Plans
Reject Emplacement Area

PLAN 5C

Aberdare Extended Emplacement Area -Rehabilitation Schedule



Area Revegetated to Open Grassland

Reject Emplacement Area

Rehabilitated Areas with Slope 10-18°

Rehabilitated Areas with Slope > 18°

Ocadastral Line

Aberdare Extended Emplacement Area -Conceptual Final Landform and Rehabilitation

PLAN 6C

Note: 1m and 10m Contour Interval, Projection MGA Zone 56