



SITE: Middle Road, Paxton NSW 2325 Australia
POSTAL: Locked Bag 806 Cessnock NSW 2325 Australia

PHONE: +61 2 4993 7200 FAX: +61 2 4993 7326

WEBSITE: www.austarcoalmine.com.au

ABN 67 111 910 822

#### **Austar Coal Mine**

#### **Community Consultative Committee Meeting Minutes**

Location: Daily Meeting Room – Austar Coal Mine Pit Top, Middle Road, Paxton

Time: 10:00am – 11:00am Date: 20 March 2024

Name	Representative
Margaret MacDonald-Hill (MMH)	Independent Chairperson
Craig Reiss (CR)	Austar Coal Mine
Julie McNaughton (JM)	Austar Coal Mine
William Farnworth (WF)	Austar Coal Mine
Maddison Stojcevski (MS)	Austar Coal Mine
Alan Smith (AS)	Community Representative
Ashlee Baker (AB) (by videoconference)	Community Representative
John Rayner (JR)	Community Representative
Claire Mitchell (CM)	Student - Observer
Apologies	
Peter Sturrock (PS)	Community Representative
Justin Cornes (JS)	NSW Police Representative
Jay Suvaal (JS)	Cessnock Council Representative
Carly McCormack (CM)	Austar Coal Mine
John Moores (JMo)	Cessnock Council Representative

1	Welcome/Introductions
	MMH – Opened the meeting 10:00am and welcomed the CCC. Apologies are noted above.
2	Declaration of Interests
	MMH asked for any changes to previous declarations of interest.
	Declarations of interests remain current for all members.
	MMH introduced MS and CM to the committee
3	Confirmation of Previous Minutes
	The minutes of the previous meeting were considered representative of that meeting. AS moved, JM
	seconded.
4	Business Arising from Previous Minutes
	Nil
5	Correspondence
	MMH noted correspondence as per agenda:
	28/9/23 & 29/09/23 – Email to RPS/MMH to CCC re Independent Environmental Audit.
	20/10/23 – Email MMH to RPS on IEA
	19/02/24 – Email MMH to DPE Chair's Annual Report
6	Mine Closure Update

#### Closure Project Status

Detail in Presentation – presented by CR.

MMH - asked when do we anticipate having feasibility studies completed. CR stated it should be finished around mid-2025.

#### b. Early Works

Detail in Presentation – presented by WF.

AS - asked what will happens to Kalingo dam and surrounding land after it is decommissioned, will Austar sell it?

WF - it will be decommissioned, and the dam wall will be removed along with the dam classification.

CR - there is potential for it be used as residential land, but decisions have not been made on this. Currently Austar's plans are to return it to grass land and forest as a post mining land use and other options may occur in the future.

MMH – how will you contact landowners regarding the Historic Borehole Rehabilitation Project, that you have previously been unable to contact?

JM - we have tracked down almost everybody and continue to attempt to contact landowners but may require the assistance of the Resource's Regulator to access a few sites.

#### 7 Environmental Monitoring Update, Incidents and Complaints

Detail in Presentation – presented by JM.

#### 8 General Business

Details in Presentation – presented by JM

AS - are you going to do the planned controlled burns soon?

JM - we have had a controlled burn planned over the past few years but were unable to conduct the burn due to weather restrictions. Austar will get in contact with RFS to attempt to reschedule the controlled burn soon.

MMH - asked about the actions from the audit – what sort of actions are required?

JM - actions were mostly administrative in nature, and quite a few were addressed by minor updates to our management plans. There are two actions outstanding that require progression of the planned closure studies and should be completed in 2026.

AS - what is happening with the railway line?

CR - our plan was to leave the foundations and remove the rail and ballast, however there is significant external interests in the railway line so plans may change.

AS - will the shafts at Kitchener SIS be filled in?

WF - it will be filled using ballast or other imported material.

#### 9 Next Meeting

Next proposed meeting date 18 September 2024. Venue and time to be confirmed.

#### 10 | Meeting Closed

MMH – Thanked the CCC and declared the meeting closed at 10:35am.

Recorded: Maddison Stojcevski 20 March 2024







## Agenda

- 1. Welcome / Introductions
- 2. Apologies
- 3. Declaration of interests
- 4. Confirmation of previous minutes
- 5. Business arising from previous minutes
- 6. Correspondence
- 7. Mine Closure Planning Update
- 8. Environmental monitoring update
- 9. Environmental Incidents / Community Complaints
- 10. General Business
- 11. Next meeting / Meeting close



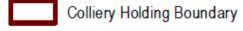


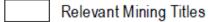


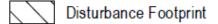


### **Closure Management Areas**

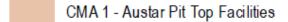
#### **LEGEND**

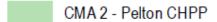


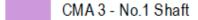




#### **CMA Boundaries**

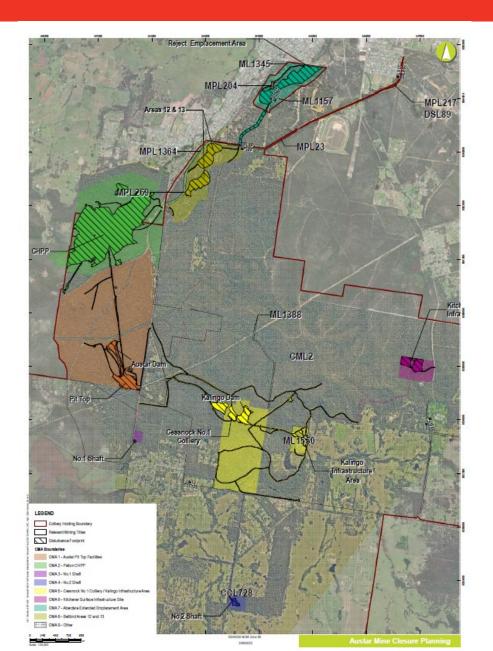




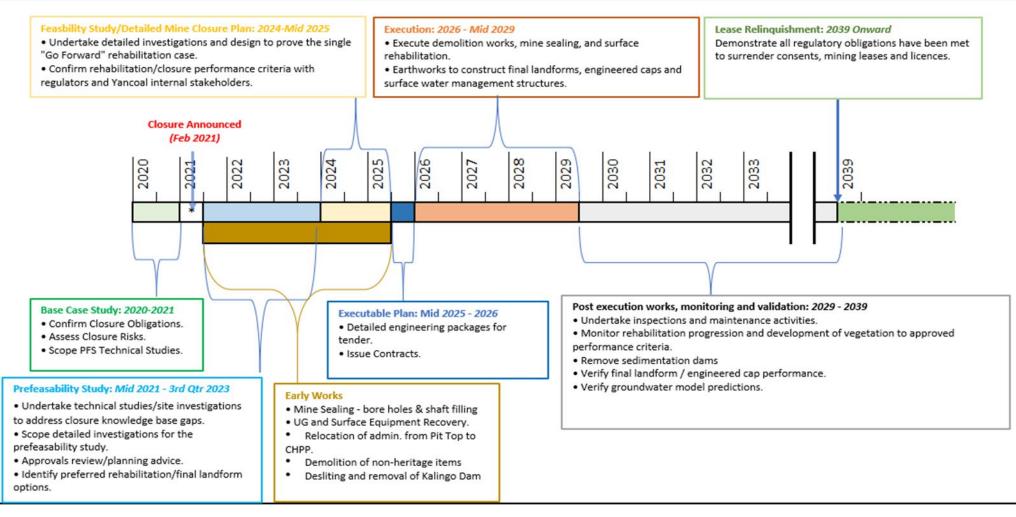




- CMA 5 Cessnock No.1 Colliery / Kalingo Infrastructure Area
- CMA 6 Kitchener Surface Infrastructure Site
- CMA 7 Aberdare Extended Emplacement Area
- CMA 8 Bellbird Areas 12 and 13
- CMA 9 Other



### **Indicative Timeline & Current Status**



Current

Status





### **Closure Planning Status**

- Pre-feasibility Study (PFS) complete and go-forward options identified for:
  - Preferred final land uses
  - Conceptual final landforms
  - Demolition strategy with consideration to heritage values
- Feasibility Study (FS) commenced including:
  - Development of Sampling Analysis Quality Management Plan (SAQMP) to set out the scope of site investigations required to address knowledge gaps identified in PFS
  - Scoping of studies and assessments to prove up the preferred rehabilitation and closure options









### **Surface Decommissioning**

- Surface decommissioning is continuing onsite with work progressing on decommissioning the conveyor gantry
- Third-party interest in offsite reuse of workshop, store and other buildings
- Third-party interest in reuse of CHPP components
- Remaining infrastructure will be demolished and removed from site



#### **Demolition**

- Demolition Study proposed demolition methodologies
- Intrusive hazardous materials survey completed
- Demolition planning has commenced including:
  - Environmental risk assessment
  - Due diligence investigations (arch, heritage, noise, ecology)
  - Review of Environmental Management Plans
  - Equipment decommissioning
  - Preparations for tendering for demolition contractor
- Early works demolition of non-heritage structures scheduled to commence in Q3 2024



### **Kalingo Dam Decommissioning**

- Kalingo Dam is being cleared of sediment ahead of dam wall removal
- Approx 50% of the sediment in the dam floor has been removed
- Sediments are being progressively sampled, characterised and given waste classification in accordance with NSW EPA requirements
- To date all samples classified as 'general solid waste (non-putrescible)'
- Sediment removed to East Open Cut reject emplacement area
- Dam wall scheduled for removal Q4 2024-Q1 2025



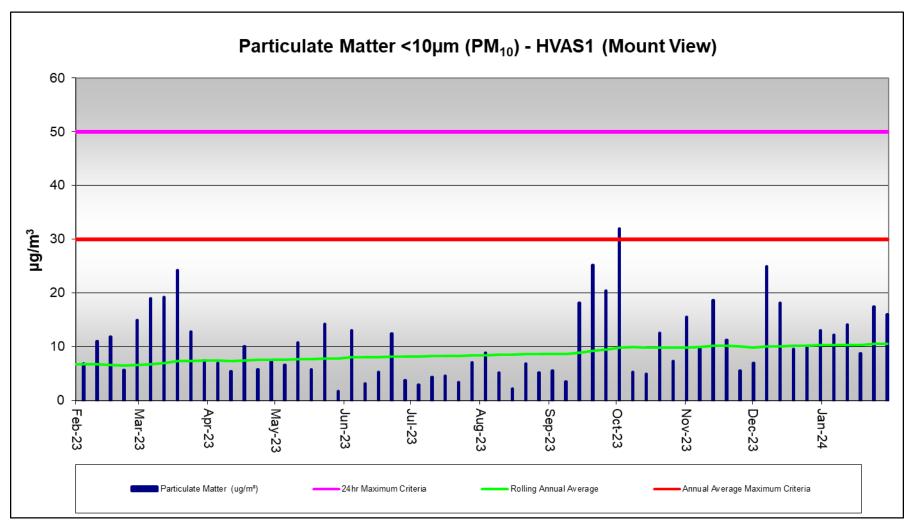
### **Historic Borehole Rehabilitation Project**

- Total of 341 boreholes on current consolidated list
- 42 boreholes have been approved through ESF2 submissions
- 157 have draft ESF2 applications under internal review / seeking landholder signoff
- 28 boreholes require minor rehabilitation works
  - May include removal of sediment fencing and debris, filling old sumps, cutting off sealed casing below ground level
- 73 boreholes requiring significant rehabilitation
  - May include clean out and sealing of boreholes (including CHPP tailings holes), modification of existing tracks and creation of drill pads, removal of extensometer housings, removal of debris, and track and site rehabilitation
- 9 water monitoring bores (future rehabilitation when no longer required)
- 32 sites require inspection and Landholder Statements

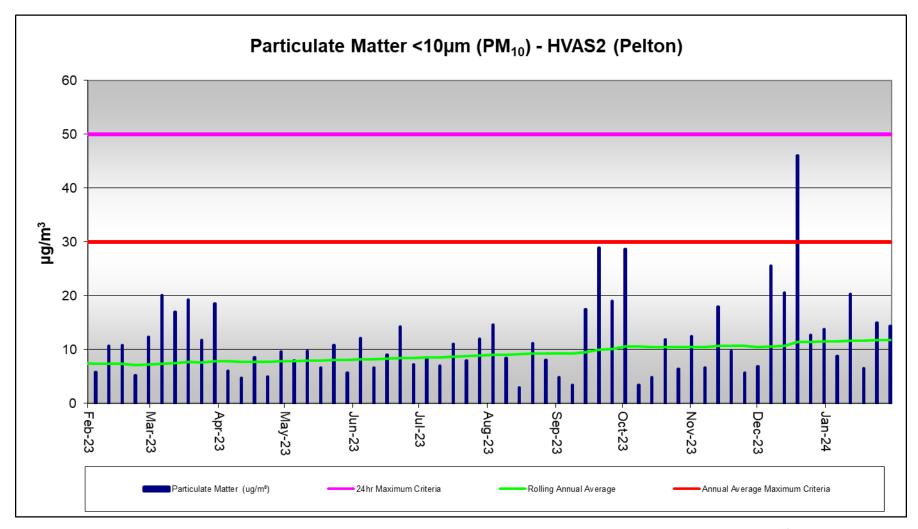




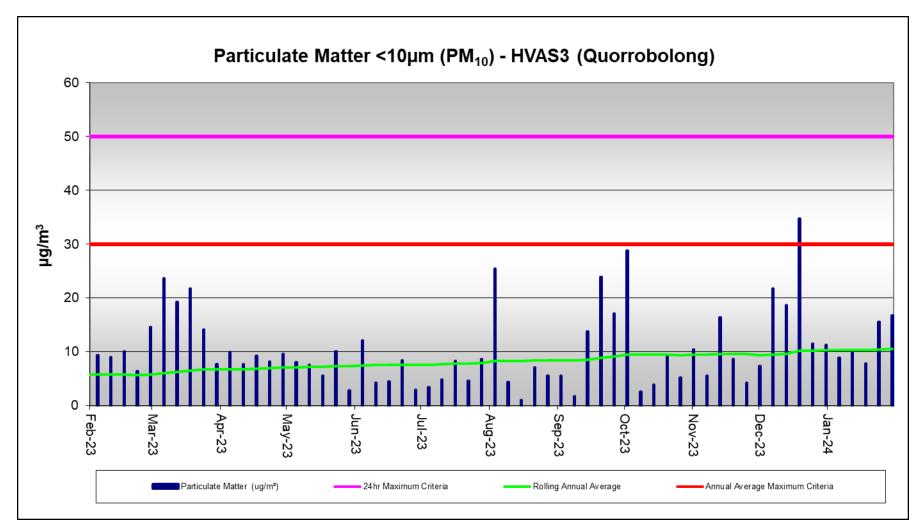




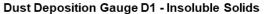


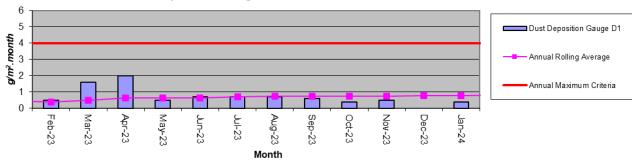




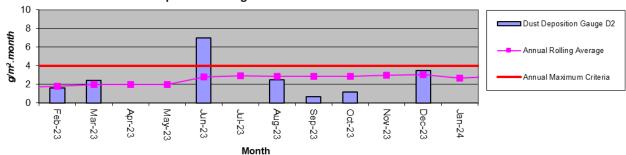




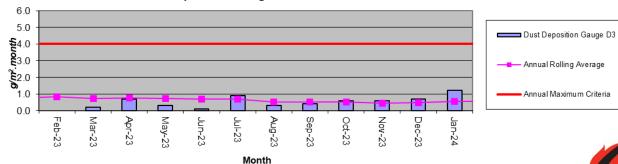




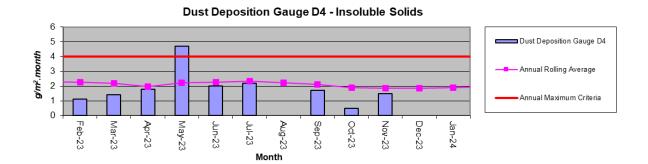
#### **Dust Deposition Gauge D2 - Insoluble Solids**

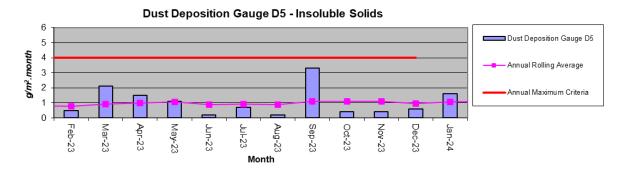


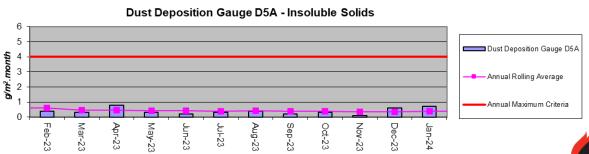
#### **Dust Deposition Gauge D3 - Insoluble Solids**



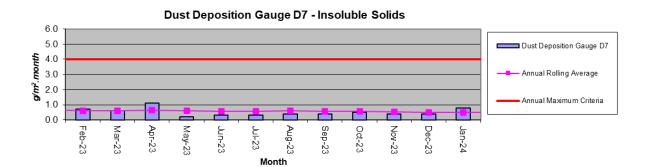


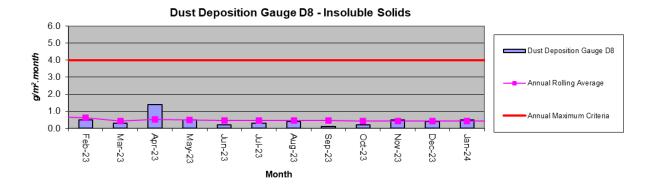


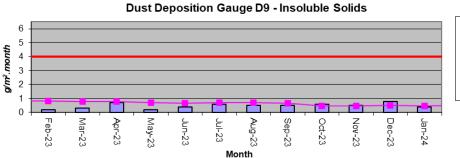





Month

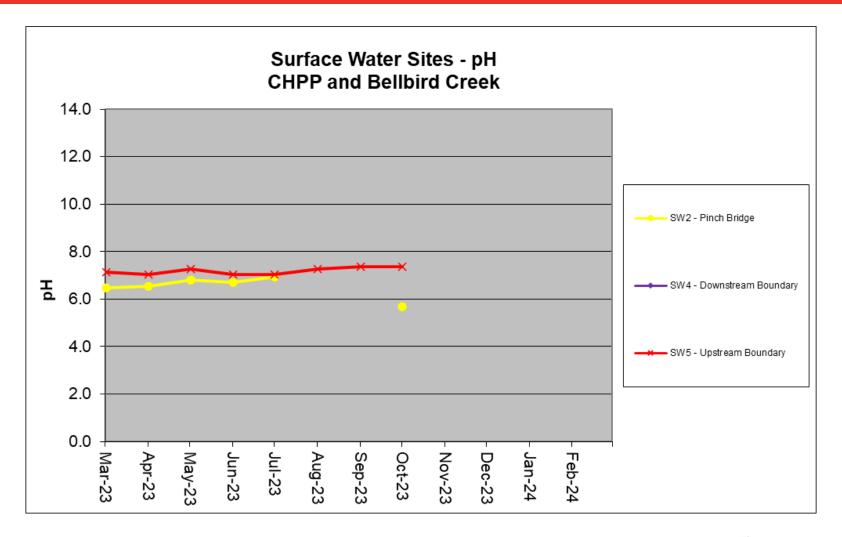




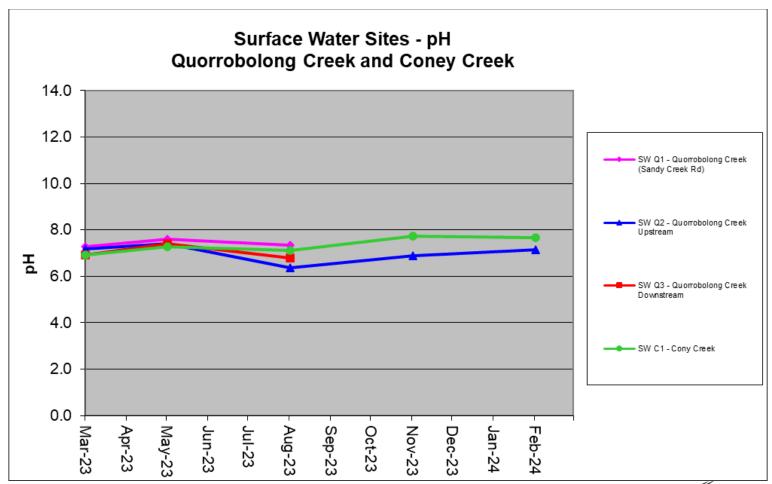




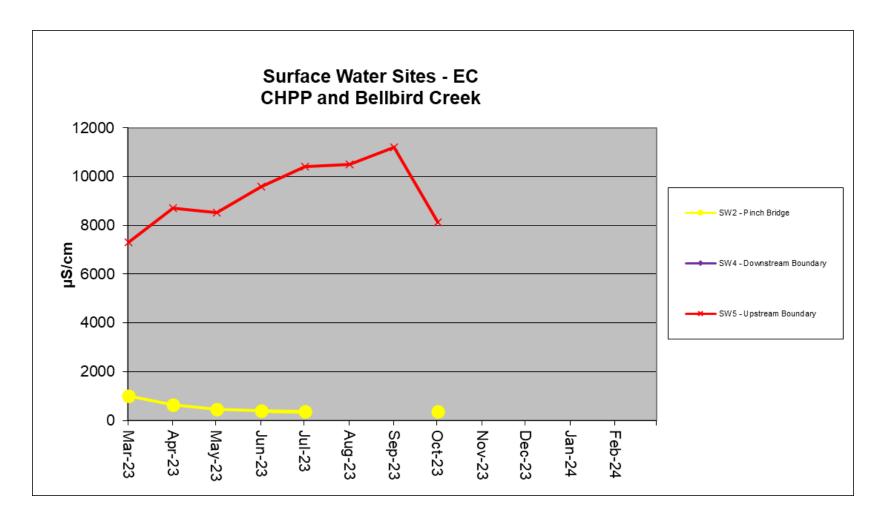




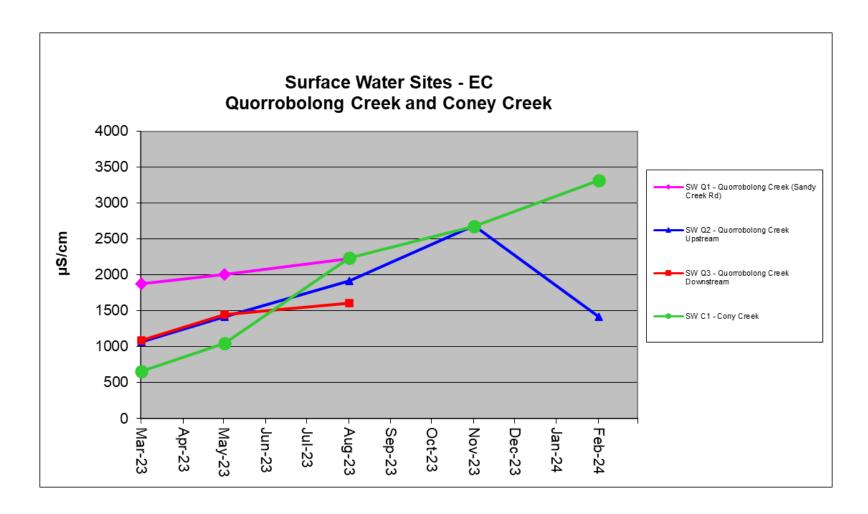




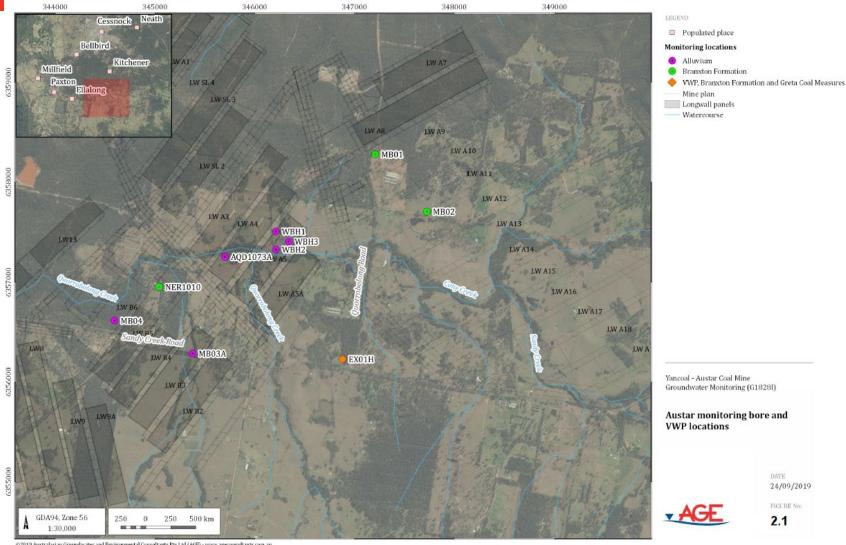







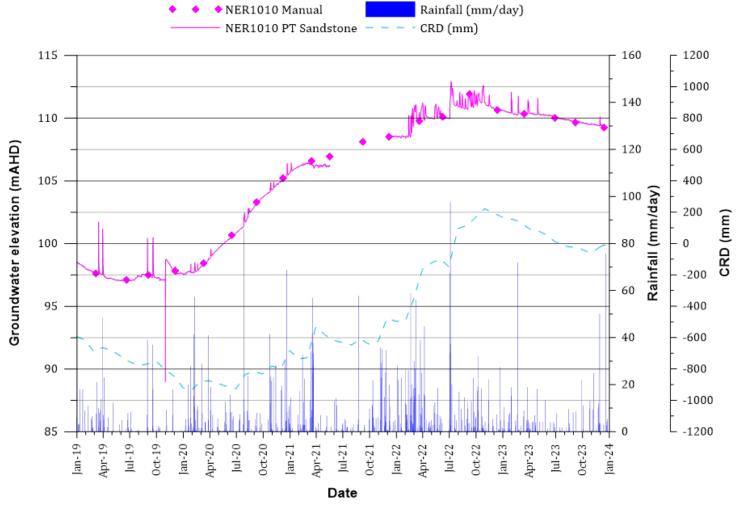






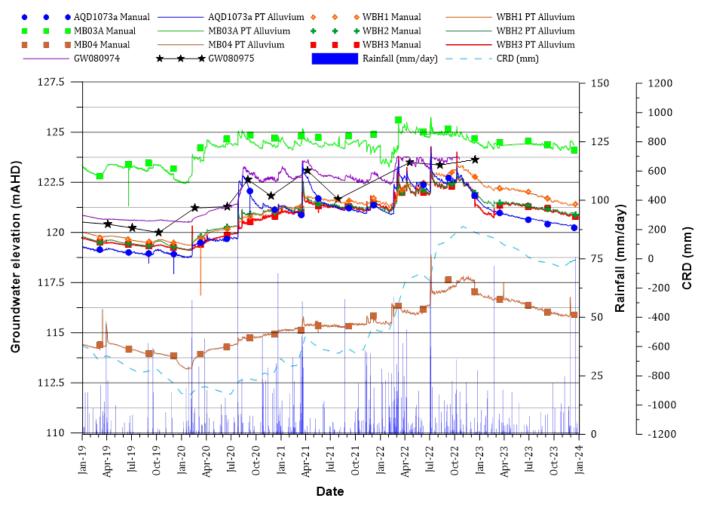






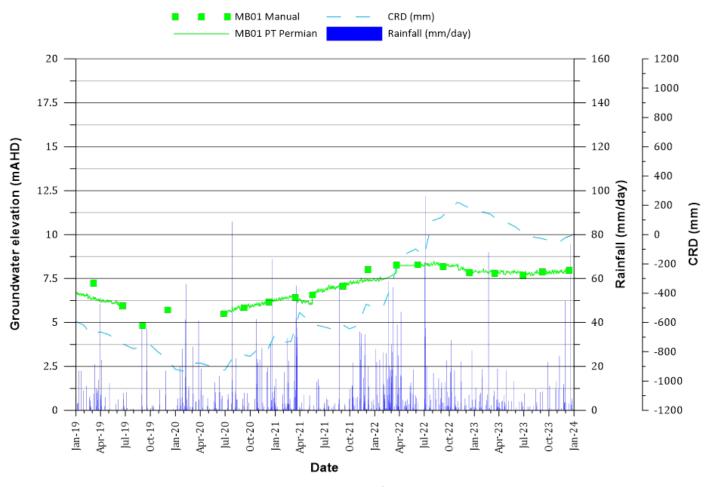
5-year NER1010 groundwater level hydrograph





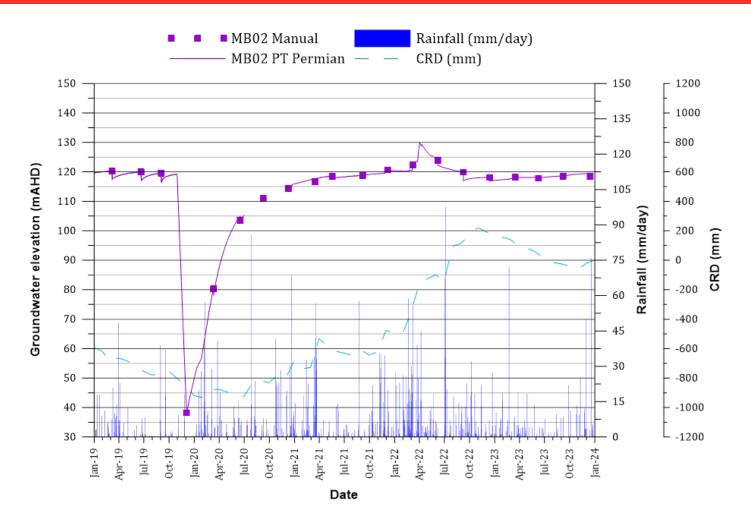
5-year stage 2 and Bellbird South alluvium and WaterNSW groundwater level hydrographs





5-year stage 3 MB01 sandstone aquifer groundwater level hydrograph





5-year Stage 3 MB02 sandstone aquifer groundwater level hydrograph



#### Noise

#### Since last CCC meeting (20 September 2023 – 20 March 2024)

#### **Noise Monitoring**

 No noise exceedances recorded during attended noise monitoring, no noise complaints

#### **Operations**

- CHPP and associated infrastructure remain non-operational
- Decommissioning works at CMA 1 Pit Top, CMA 2 Pelton CHPP, CMA 4 –
   No.2 Shaft and CMA 5 Kalingo Infrastructure Area









### **Environmental Incidents and Complaints**

 There have been no reportable incidents or community complaints since the last CCC meeting on 20 September 2023




#### **Environmental Incidents**

#### On-going Drainage Line Investigation — CHPP (since 6 June 2017)

- Reported to NSW EPA in monthly status reports required by EPL
- Some historic orange staining observed during all monitoring events since previous meeting
- Drainage line is drying out and groundwater level has dropped
- Notable actions completed to manage the issue:
  - Additional pumping to prevent ponding and seepage in open drains
  - Desilting of the Precipitate Dam, July 2021 (potential contamination source)
  - Inclusion of acid mine drainage analysis during the Site Investigations program, June 2022
  - Desilting mine water drains close to the drainage line under investigation, construction of drains on Product stockpile to relocate mine water flows
  - Geochemical assessments as part of closure planning









# **General Business – Bushfire Management**

- Management of fire breaks with slashing scheduled for March.
- Fire trail maintenance works in Kalingo area undertaken in September 2023
- Bushfire Management Plan was updated in November 2023. Plan will be forwarded to RFS.





# **General Business – Community Support Program**

The Austar Community Support Program for 2024 has been finalised, with the following organisations supported through the project:

- Cessnock District Netball Association Sharing the dignity station
- Kiray Putjung Aboriginal Corporation NAIDOC celebrations
- Kitchener Public School P&C KPS joins Drum Corp
- Hunter Wildlife Rescue watering stations for wildlife.

Thanks to Margaret for her help in assessing the applications.

Austar is also supporting the CRLFC and the Cessnock Council Mayoral Scholarships in 2024/



### **General Business – Reporting**

#### **Published on Austar website:**

- Air Quality and Greenhouse Gas Management Plan (approved 12/3/2024)
- Environmental Management Strategy (approved 12/3/2024)
- Annual Review
- Annual Rehabilitation Report and Forward Program

#### **Additional reporting:**

- NGERs reporting lodged October 2023
- Annual Review was lodged September 2023
- EPL Annual return was lodged February 2024



### **General Business – Independent Environmental Audit**

- The three yearly Independent Environmental Audit (IEA) was held on 31 October and 1 November 2023 by RPS, with specialist auditors in water management, air quality, subsidence, acoustics and rehabilitation.
- The audit identified four non compliances (three previously reported) and provided seven recommendations and five actions, three of which have been closed out and two which are scheduled and planned as part of the feasibility study for closure.



### **General Business**

#### Other Business -



